Measures pertaining to the fish inside the port at the Fukushima Daiichi Nuclear Power Station (Progress of construction for main installation work for the net to prevent the fish from leaving at the east sea wall, and the commencement of re-cover of the seabed soil in units 1-4 intake open channel, etc.)

< R e f e r e n c e d o c u m e n t > O c t o b e r 1 3 , 2 0 2 3 Tokyo Electric Power Company Holdings, Inc. Fukushima Daiichi Decontamination and Decommissioning Engineering Company

- To prevent fish containing high cesium concentrations from escaping outside of the port, TEPCO has been implementing the following multilayered measures pertaining to the fish inside the port.
 - ① Improving environment of the port : covering the seabed soil inside the port and reducing the amount of cesium flowing into the port (paving, etc.)
 - 2 Catching the fish in addition to keeping them in place : Along with installing multiple nets for preventing fish from leaving and gill nets, etc. inside the port to prevent fish from leaving that area, we have also been catching fish.
 - ③ Monitoring: We continue to measure the cesium concentrations in fish caught inside the port and monitor its trends.
 - In addition to existing measures, the following measures will be implemented going forward.

- ① Measures to improve the environment of the port such as removing rubble and paving will be implemented in a planned manner to reduce the cesium concentration of seawater within the units 1-4 intake open channel to less than 1 Bq/liter. To deal with the sand deposits, the sediment deposition will be sampled to gather information to consider the measures and a silt fence was installed at the outlet for the drainage channel K in January 2023.
- 2 Measures to catch the fish and prevent them from leaving that area by the use of gill nets, and others have been strengthened in light of the suspension of black rockfish shipment in February, 2022. In addition, the net to prevent the fish from leaving at the east sea wall will be replaced with nets made of strong and corrosion-resistant polyester monofilament nets and steel pipe piles (main installation). The construction to extend new nets to surround the units 1-4 intake open channel commenced on July 26. Other measures at the port entrance to prevent the fish from leaving such as measures using underwater sound will continue to be considered.

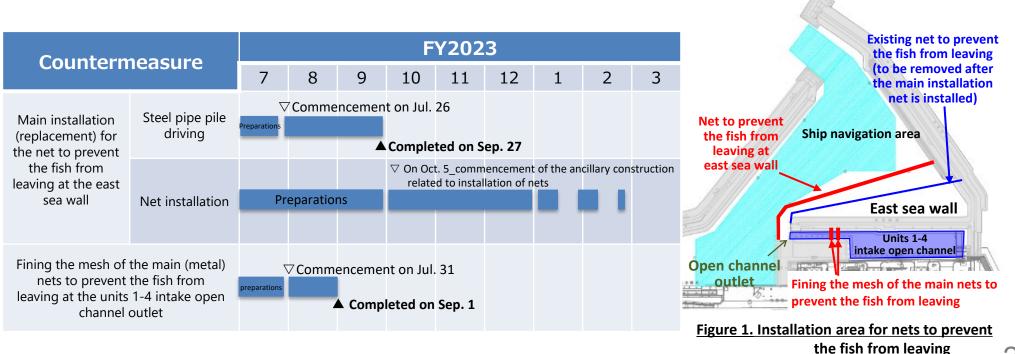
 \leq Announced <u>on September 27, 2022 (updated on June 5, 2023) only in Japanese</u>, and <u>on June 26 and July 24</u>, 2023 \geq

- On July 26, we commenced main installation work for the nets to prevent the fish from leaving at the east sea wall and the driving of steel pipe piles was completed as of September 27. We are currently engaged in ancillary construction to install high durability nets. And, as of September 1, we had completed fining the mesh size of the nets (mesh size of 5cm to 2cm) to prevent the fish from leaving at the outlet of units 1-4 intake open channel.
- Out of the countermeasures that we announced on June 26, we are ready for "re-cover of the seabed soil inside the aforementioned open channel," and will begin construction on October 16 if weather permits.
- In conjunction with the commencement of the construction, we have implemented the survey for the concentration in seawater near the seafloor inside the units 1-4 intake open channel. The analysis results have shown that cesium-137 concentrations in the seawater and in the seabed soil tends to be similar with previous ones. However, we observed that cesium-137 concentrations in interstitial water (seawater contained in seabed soil) were a factor of 10 higher than the seawater.
- We continue to work on measures pertaining to the fish inside the port including the environmental improvement of the port.

1. Progress of measures pertaining to the fish inside the port



- In order to strengthen to prevent fish from leaving around the units 1-4 open intake channel, we are replacing the nets to prevent the fish from leaving installed around the east sea wall with steel pipe piles and high durability nets (extremely strong and corrosion-resistant polyester monofilament nets). Additionally, we commenced the construction for main installation (replace) of these nets so they extend around the outlet of the units 1-4 intake open channel on July 26.
 - Driving of steel pipe piles was completed as of September 27.
 - •Currently, ancillary construction in order to install high durability nets to steel pipe piles (installation of mounting materials, etc.) has been advanced while prioritizing safety if weather permits.
- We commenced fining the mesh of the nets (mesh size of 5cm to 2cm) to prevent the fish from leaving at the units 1-4 intake open channel outlet in order to further strengthen functions for preventing fish leaving on July 31, and <u>completed</u> <u>as of September 1.</u>



2

2-1. Commencement of the seafloor re-covering construction inside the units 1-4 intake open channel in order to improve environment of the port

- In order to improve the environment of the port, we have planned to re-cover the seafloor inside the units 1-4 intake open channel. Since the preparations are now completed, <u>we will commence the construction on October 16</u>.
- In order to prevent the sediment layer from lifting, a small amount of sand overlay will be implemented at first. After that, the full construction will be implemented gradually. (First layer: sand overlaying approx. 30~50cm, Second layer: soil overlaying approx. 20cm)
- We aim to complete re-covering by the first half of FY2024 and will proceed with the construction prioritizing safety, taking account the weather conditions, etc.

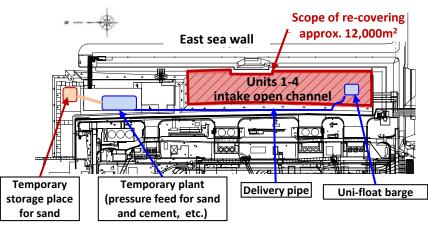


Figure 2. Overview of re-covering construction



Figure 3. Using a uni-float barge for sand overlaying work

The uni-float barge is brought from land and assembled inside the Units 1-4 intake open channel.

	∇
ring	Second layer: Soil covered layer ^{%2} (Thickness: approx. 20cm)
¥1 [™]	First layer: Sand covered layer (Thickness: approx. 30-50cm)
	Sediment layer [High density] (Thickness: 50cm(average))
	Existing covered layer (completed until July 2012)
	Seabed soil/sand that existed at the time of the accident
	Figure 4. Layer details

TEPCO

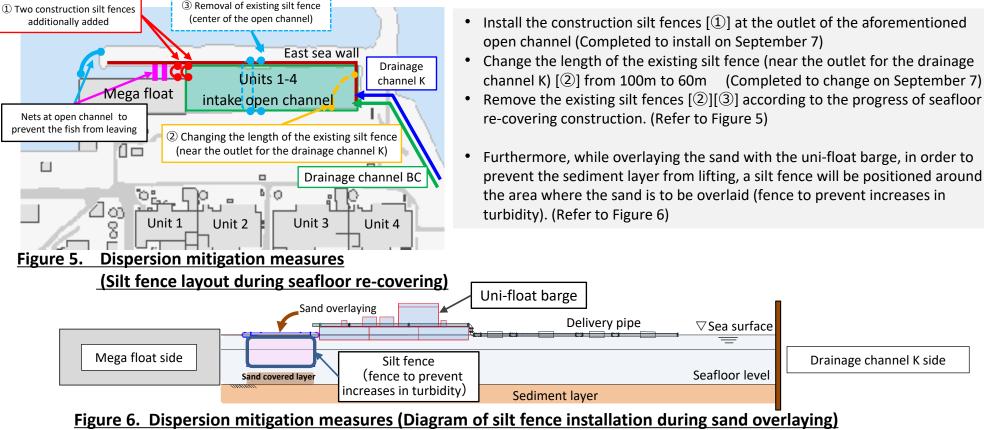
 %1 Re-covering layer specifications will be adjusted flexibly depending on the status of the work.
%2 Covering with improved materials made of soil and cement

Implementation	FY2	023	FY2024
details	September	October	The first half of the fiscal year
Preparations	Sep. 7 Additional installation and length ch Sep. 11° Uni-float barge assem	ange of silt fences inside the intake open channel bly/installation of temporary plant	1
Seafloor re-covering		▼ Oct. 16~ (planned) Small am ▼ Full construction (san	

無断複製・転載禁止 東京電力ホールディングス株式会社

2-2. Dispersion mitigation measures during the seafloor re-covering construction inside the units 1-4 intake open channel in order to improve the environment of the port


- Inside the units 1-4 intake open channel, silt fences are installed near the outlet for the drainage channel K (②) and in the center of the open channel (③) in order to mitigate the dispersion of radioactive substances into the port. (Refer to Figure 5)
- During the seafloor re-covering period, silt fence ② and ③ need to be temporarily removed due to interference with work. However, dispersion mitigation measures shown in Figure 5,6 will be implemented.
- By implementing these dispersion mitigation measures in multiple layers, we will proceed with the construction while mitigating the dispersion of radioactive substances from the aforementioned open channel.



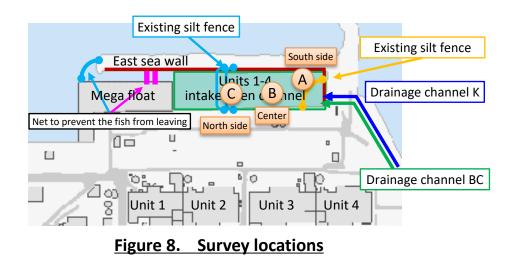
T=20

3-1. Survey for the concentrations in seawater near the seafloor inside the units 1-4 intake open channel

- On May 18, a fish caught inside the unit 1-4 intake open channel was found to have high cesium-137 concentration, so we implemented a survey of the seawater and the seabed soil.
- In order to confirm that the fish had been affected by seabed soil that contains high cesium-137 concentrations, we took samples of seawater from near the sea surface and also near the seafloor, as well as samples of seabed soil and analyzed them to measure cesium-137 concentrations. We also used a centrifuge to separate the seawater contained in the seabed soil (interstitial water) from the soil and performed cesium-137 concentration analyses. (Refer to figure 7)
- These surveys were conducted inside the units 1-4 intake open channel at three locations; (A) on the south side near the outlet for the drainage channel K, (B) in the center and (C) on the north side. (Refer to Figure 8)







• The metal nets which prevent the fish from leaving are installed to enclose the units 1-4 intake open channel outlet, so fish cannot leave the open channel.

3-2. Results of the survey for concentration in seawater near the seafloor inside the units 1-4 intake open channel



- Cesium-137 concentrations in the seawater near the sea surface were approximately the same in the center and on the north side (2.7-2.8Bq/liter), and slightly higher on the south side (8.2Bq/liter). The reason why they are slightly higher on the south side is most likely because this is closer to the outlet for the drainage channel K considering the fact that the results from regular monitoring conducted on the same day of the survey showed that concentrations in drainage channel K was approximately the same at about 7.4Bq/liter.
- Cesium-137 concentrations in the seawater near the seafloor did not differ much according to location and were lower than the concentrations at the sea surface (2.0-2.5 Bq/liter). So, this survey indicates that there is no direct impact from the seabed soil.
- Cesium-137 concentrations in the interstitial water extracted from the seabed soil were a factor of 10 higher than those at the sea surface and near the seafloor (16-46Bq/liter), which is higher than the average annual concentration found in the seawater near the sea surface of the open channel calculated from regular monitoring results (5.3Bq/liter). Furthermore, cesium-137 concentrations for the seabed soil were between 38,000-120,000 Bq/kg and the seabed soil/interstitial water cesium-137 concentration ratio (distribution coefficient) was between 1,100-7,500 liter/kg

Object	ltem	Unit	North side	Center	South side	Notes	
Seawater (sea surface)				2.8	2.7	8.2	Analysis result from the south side was approximately the same as drainage channel K analysis result taken on the same day of the survey (7.4Bq/liter)
Seawater (seafloor)	Cesium-137	Bq/liter	2.3	2.0	2.5		
Interstitial water	Cesium-157		31	46	16		
Seabed soil		Bq/kg	38,000	51,000	120,000	Approximately the same as the results in January (36,000-130,000Bq/kg)	
Distribution coefficient (Concentration of seabed soil/ Concentration of interstitial water)		liter/kg	1,200	1,100	7,500		

Analysis results in the units 1-4 intake open channel (Date of survey : September 1)

* : As the cesium that organisms take into their bodies is mainly cesium dissolved in water, seawater and interstitial water were analyzed after filtration.

©Tokyo Electric Power Company Holdings, Inc. All Rights Reserved.

Measures pertaining to the fish inside the port at the Fukushima Daiichi Nuclear Power Station



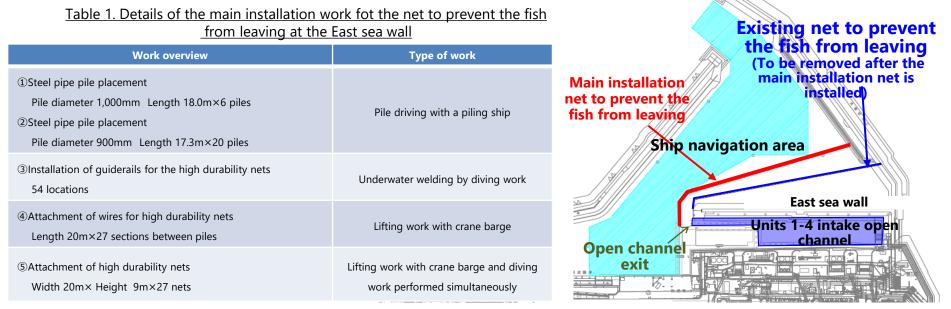
- To prevent fish containing high cesium concentrations from escaping outside of the port, TEPCO has been implementing multilayered measures pertaining to the fish inside the port which include improving the environment of the port, catching the fish in addition to keeping them in place, and monitoring the port.
- In addition to existing measures, the following measures will be implemented going forward.
 - ① Measures to improve the environment of the port such as removing rubble and paving will be implemented in a planned manner to reduce the cesium concentration of seawater within the Units 1-4 intake open channel to less than 1 Bq/L. To deal with the sand deposits, a silt fence will be installed at the discharge outlet of K discharge channel and the sediment deposition will be sampled to gather information to consider the measures.
 - ² Measures to catch the fish and prevent them from leaving that area by the use of gill nets, and others have been strengthened in light of the suspension of black rockfish shipment in February, 2022. In addition, the net to prevent the fish from leaving at the East sea wall will be replaced with nets made of strong and corrosion-resistant polyester monofilament nets and steel pipe piles (main installation). The new net will be extended to surround the Units 1-4 intake open channel. Other measures at the port entrance to prevent the fish from leaving such as measures using underwater sound will continue to be considered.
 - ③ The cesium concentration of seawater in the port and the status of the fish will continue to be monitored.

<u>Announced on September 27, 2022 (updated on June 5, 2023) only in Japanese></u>

- Among the additional measures mentioned above, design, procurement and other preparations to start "the main installation work for the net to prevent the fish from leaving at the East sea wall" has been completed and preparations are underway so that construction can begin in July with the goal of operation by the end of 2023.
- In response to the sampling results of the sediment deposition in the Units 1-4 intake open channel as well as the detection of the high cesium concentration in the black rockfish caught on May 18 in the Units 1-4 intake open channel, surveys and measures pertaining to the fish inside the port will be strengthened further. A survey will be conducted of the cesium concentration of seawater gathered near the seafloor in the Units 1-4 intake open channel, the seabed soil in the Units 1-4 intake open channel will be covered again, the mesh size will be made finer of the main installation net to prevent fish from leaving at the Units 1-4 intake open channel exit, and the environmental improvement for the entire port will be considered.
- We will continue to work on measures pertaining to the fish inside the port including the environmental improvement in the port.

1. Main installation work for the net to prevent the fish from leaving at the East sea wall

- The net to prevent fish from leaving installed near East sea wall will be main installation by replacing with a permanent net made of steel pipe piles and strong and corrosion-resistant polyester monofilament nets, and extended to surround the Units 1-4 intake open channel exit to strengthen the measure to prevent fish from leaving from around the Unit 1-4 intake open channel. (The existing net to prevent the fish from leaving will be removed.)
 - The net to prevent the fish from leaving will encompass an area as large as possible surrounding the Units 1-4 intake open channel exit while also ensuring that ships can pass safely through the port. The net will cover the full water depth in the area from the seafloor to sea level, and will be made with a small mesh size of around 4 cm.
 - Because the net function can degrade due to various aging phenomena including corrosion due to seawater, damage in high waves, and sinking due to adhesion of marine organisms, it will be made with steel pipe piles and high durability netting.
 - Preparations are ongoing so that construction can begin in July. We aim to begin operation by the end of this year.
 - During construction, the current net to prevent the fish from leaving will be left in its place and other measures to prevent the fish from leaving such as maintaining the gill net at the port entrance and adding additional cage net near the sea wall will be implemented.



*See the following slides for details of the net construction work

Diagram 1 Area where the net to prevent the fish from leaving will be installed

8

<Reference Material> June 26, 2023

TEPCO

ΤΞΡϹΟ

[Reference] Main installation net to prevent the fish from leaving (Placement of the steel pipe piles/installation parameters of the high durability nets)

[Placement of the steel pipe piles (Diagram 2)]

 Piles with a diameter of 1000 mm will be used for Area 1 where heavily affected by wave power from outside of the port, and piles with a diameter of 900 mm will be used for Area 2 that is less affected by wave power.

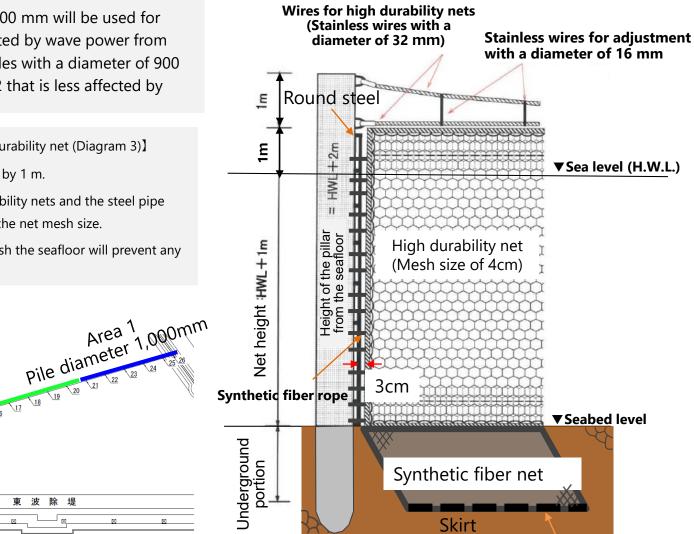
[Installation parameters of the high durability net (Diagram 3)]

The net will rise above sea level by 1 m.

Area 2 Pile diameter 900mm

3

- The gap between the high durability nets and the steel pipe piles will be 3 cm, smaller than the net mesh size.
- The skirt of the net that will brush the seafloor will prevent any rock fish from escaping.



Synthetic fiber net

Chain

Skirt

Diagram 3 Net installation

Diagram 2 Placement of the steel pipe piles

東波除堤

 $\frac{10}{10} \frac{11}{12} \frac{13}{13} \frac{14}{15} \frac{16}{16} \frac{17}{12} \frac{18}{18}$

[Reference] Main installation net to prevent the fish from leaving (Placement of steel pipe piles/attachment of high durability nets)

ΤΞΡϹΟ

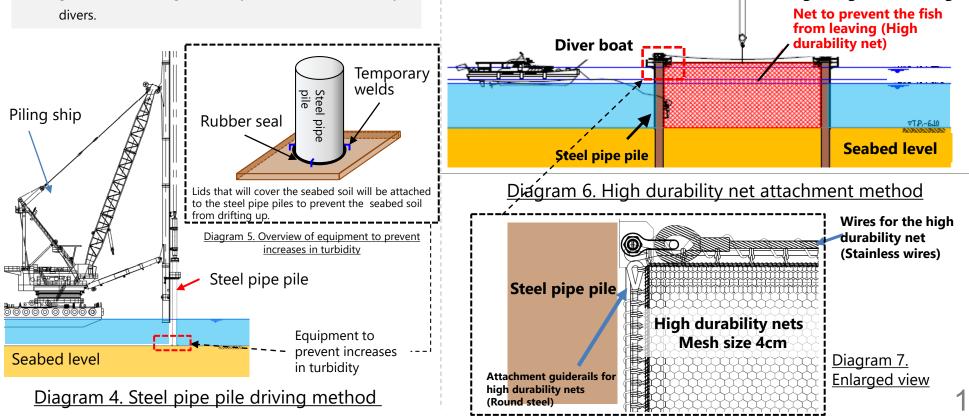
Lifting using a crane barge

[Placement of steel pipe piles]

- Steel pipe piles that will be the support for the high durability nets will be placed in front of the Eastern wave breaker at 20 m intervals using 50-ton piling ships
- To prevent the seawater from getting more cloudy during construction, steel pipe piles will be equipped with a lid designed to prevent increases in seawater turbidity.
- Once the steel pipe piles are in place, the attachment guiderails for the high durability nets will be welded on by divers.

[Attachment of high durability nets]

- Wires for attaching high durability nets will be lifted with a 250ton crane barge and installed between the steel pipe piles.
- High durability nets will be lifted with a crane barge and bound to the wires and piles by a diver.
- During the construction work , gill nets keep placed at the port entrance and basket nets will be added near the breakwater.



2-1. Survey of seawater concentration near the seafloor in the Units 1-4 intake open channel

- TEPCO
- A high Cesium-137 concentration of 18,000 Bq/kg was observed in a black rockfish caught on May 18 at the Units 1-4 intake open channel.
- According to the daily seawater sampling on the south side of the Units 1-4 intake open channel, the average of concentration Cesium-137 in seawater near the sea surface in FY2022 was about 5 Bq/L, its concentration is difficult to explain based on the knowledge that the cesium concentration factor in fish is 100 ((Bq/kg)/(Bq/L)).
- As the cesium concentration of the seabed soil in the open channel was found to exceed one-hundred thousand Bq/kg, the cesium concentration of the seawater near the seafloor and containing in the seabed soil (interstitial water) could be higher than that of the seawater at sea level taken in the seawater sampling. Taking this into account, <u>the cesium concentration in the seawater near the seafloor, seabed soil, and seawater in the seabed soil near where the black rockfish was caught will also be surveyed.</u>

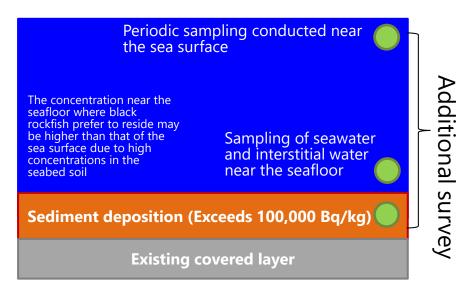


Diagram 1. Cross section of the open channel

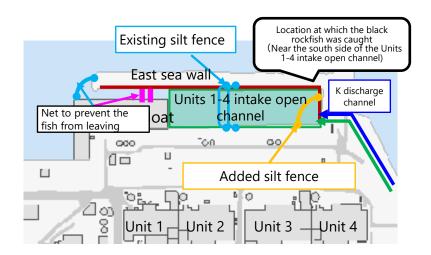
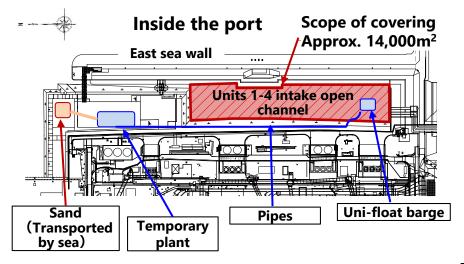


Diagram 2. Location where the black rockfish was caught (survey location)

2-2. Recover of the seabed soil in the Units 1-4 intake open channel



- In January 2023, the seabed soil in the Units 1-4 intake open channel was sampled and analyzed. Results showed that the cesium concentration of the sediment deposition in the open channel was high (Announced on April 27, 2023 only in Japanese).
- Following these results, as we were studying countermeasures against sediment deposition, as shown in 2-1, high cesium concentration were detected in a black rockfish caught in the Units 1-4 intake open channel.
- Measures against sediment deposition will be quickly implemented, along with investing the cause of the high cesium concentration detected in the black rockfish.
- Specifically, the seabed soil will be covered again. This is much less likely to damage the cover placed in 2012 compared to dredging and can be performed quickly.
- Because sand will continue to flow into the open channel from the discharge channel especially during rain, there will be discussions of reducing the flow of sand from the discharge channel and dredging after the seabed soil is recovered.





Before covering the seabed soil using cement based material, sand mixed with seawater will be scattered from a uni-float barge to prevent the sand from lifting.

Diagram 1. Seabed soil covering work plan

Diagram 2. Covering using a uni-float barge (sand covering/soil covering)

2-3. Fining the mesh of the main installation net to prevent the fish from leaving at the Units 1-4 intake open channel exit

- As a measure to prevent the fish from leaving, a main installation metal net to prevent the fish from leaving with a mesh size of 5cm has been installed at the Units 1-4 intake open channel exit in October, 2021.
- With these measures, we believe that fish with a height and width exceeding 5 cm, such as the black rockfish caught on May 18, will not escape outside the open channel, but as an additional measure, the mesh size will be made finer to strengthen the function of preventing fish from leaving.

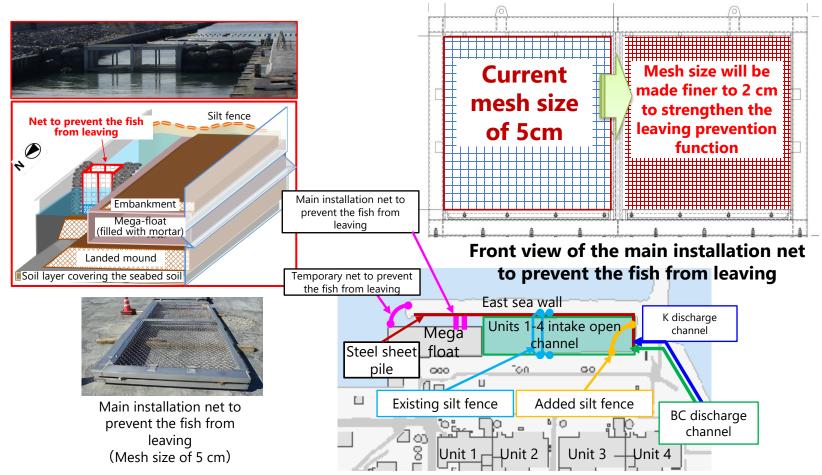


Diagram 1. Measures to prevent the fish from leaving installed at the Units 1 through 4 open intake channel exit

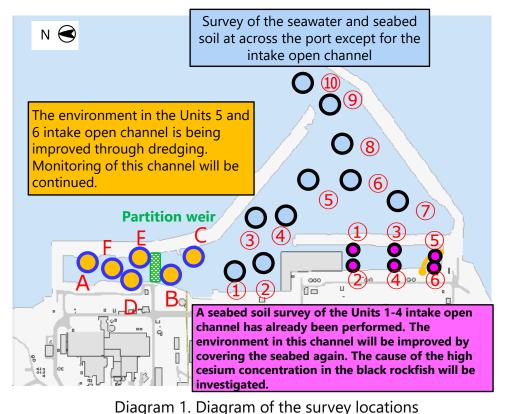
<Reference Material > June 26, 2023

τΞρςο

ΓΞΡϹϹ

2-4. Discussions on the environmental improvement for the entire port (Surveys and measures against the sediment deposition)

- Surveys have been already conducted of the sediment deposition in the Units 5 and 6 intake open channel and the Units 1-4 intake open channel.
- In light of the findings regarding state of the Units 1-4 intake open channel, the original plan to sample the sediment deposition across the port will be enhanced to sampling of the seawater of sea surface, middle and seafloor in addition to the sediment deposition to analyze cesium concentration.
- The need for additional surveys and measures will be considered if high cesium concentrations are observed at any of the sampling locations.
- The Units 5 and 6 intake open channel is currently being dredged to remove the sand deposits. The current monitoring schedule for this open channel will remain for the time being.



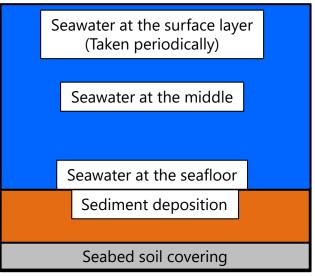


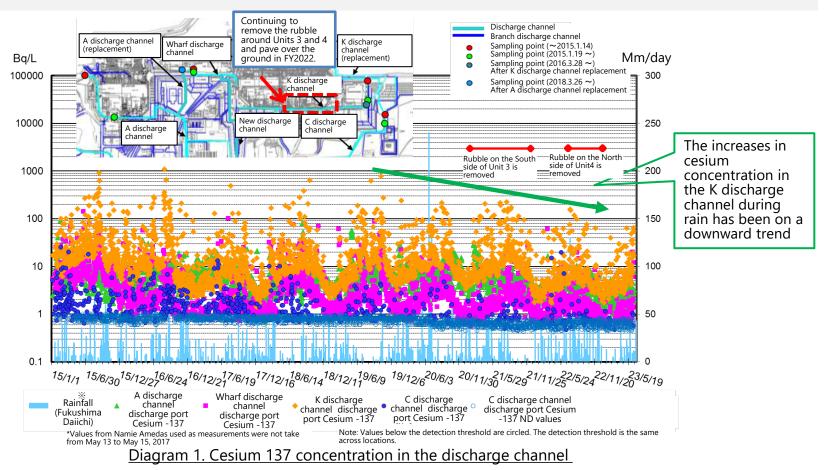
Diagram 2. Survey methods across the port except for the Units 1-4 intake open channel and the Unit 5 and 6 intake open channel (subject to sampling)

2-5. Discussions on the environment improvement for the entire port (Improvement of the water quality in the K discharge channel)

TEPCO

15

- Measures to reduce the amount of cesium that flows into the port from the K discharge channel continue to be implemented as part of the environmental improvement in the port measures. As a result, increases in cesium concentration during rain has been on a downward trend.
- Progress continues to be made in these measures in FY2023, for example, through removing the rubble around the Unit 3 turbine building shed and paving over the west side of the Unit 3.
- With the aim of reducing the cesium concentration of seawater in the Units 1-4 intake open channel will be below 1 Bq/L, we will work to reduce the concentration in K discharge channel by considering to move up the schedule for the rubble removal from around Units 1-4 and paving the ground, and implement measures to reduce the outflow of sand.



3. The schedule

TEPCO

Main installation works for the net to prevent the fish from leaving on the East sea wall will be prioritized. At the same time, measures to address the sediment deposition in the Units 1-4 intake open channel and the investigation of the high cesium concentration observed in the black rockfish will be carried out.

	FY2023										FY2024				
Measures	1Q 2Q			3Q						4Q		2Q	3Q	40	
	6	7	8	9	10	11	12	1	2	3	1Q	20	54	τų	
1. Main installation works for the net to prevent the fish from leaving on the East sea wall	Pre	oaratio	n	Perfor	m cons	structio	on								
2-1 Survey of seawater concentration near the seafloor in the Units 1-4 intake open channel					ium cone works to				e						
2-2 Recover of the seabed soil in the Units 1-4 intake open channel		Prepar	ation	_			Ρ	erform	i const	ructior	1			ï	
2-3 Fining the mesh of the maininstallation net to prevent thefish from leaving at the Units 1-4 intake open channel exit	Pro	eparati		form c	onstru	ction									
2-4 Discussions on the environmental improvement for the entire port (Surveys and measures against the sediment deposition)															
2-5 Discussions on the environment improvement for the entire port (Improvement of the water quality in the K discharge channel)				(ru	lule of tl Ibble rei nt sanc	moval/p	aving o	ver of gi	round)	uality im Ires	nprovem	nent wor	k	•••	

ΤΞΡϹΟ

[Reference] Measures to catch the fish in the port (status of gill nets)

- Additional multilayered measures have been implemented to catch the fish in the port and prevent the fish in the port from leaving. As a result of these measures, the number of specimens caught and analyzed has increased significantly from 88 in FY2021 to 415 in FY2022.
 - ① Added inner net ③ and a gill net near the East sea wall (2022/2/21~)
 - 2 Increased the number of times the gill net was deployed in the port (from two times a week to three times a week) (2022/3/1~)
 - ③ Installed multiple nets and fish-collecting lights in some gill nets on a trial basis (Changed up the location periodically) (2022/4/22~)
 - ④ Installed basket nets near the wharf in the port and near the North and South sea wall (2022/5/12,19~)
 - (5) Installed basket nets in the Units 1-4 open intake channel (2022/5/26~)
 - 6 Added additional inner nets ④. Started long lining on a trail basis (2022/7/20,28~)
 - \odot Added additional cage nets to catch black rockfish in their spawning season (2023/3/30 \sim)



The open channel for Units 1 through 4 is a closed off area, sandwiched by the seawall and the Eastern wave breaker, with the exit to the port blocked by the mega-float. The main net to prevent fish from escaping was installed at the exit to the port in October 2021 and a steel sheet pile was installed at the Eastern wave breaker.

17

ΓΞΡϹΟ

[Reference] State of fish catching inside the power station port

- Following increased efforts to catch the fish in the port implemented in February 2022 and onward, the number of specimens caught and analyzed has increased significantly from 88 in FY2021 to 415 in FY2022. The number of specimens analyzed with cesium concentrations exceeding 100 Bq/L has also increased accordingly.
- The trend of a higher number of fish with a cesium concentration exceeding 100 Bq/kg coming from near the East sea wall and the Units 1-4 intake open channel continued from FY2021 to FY2022. In particular, the cesium concentration of all of the fish caught inside the Units 1-4 intake open channel exceeded 100 Bq/L.
- We will continue to strengthen our efforts to catch fish by improving upon catching methods and adding nets.

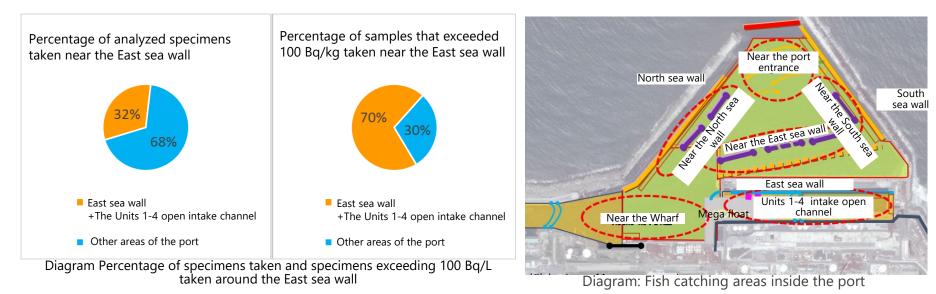


Table Number of specimens analyzed for each area and the number of specimens that exceeded 100 Bq/L

		Total	Percentage of		FY2019			FY2020	Percentage of		FY2021	Percentage of		FY2022	Percentage of
	Number of samples analyzed	samples that	fish samples with cesium concentrations that exceeded 100 Bq/kg	Number of samples analyzed	Number of samples that exceeded 100 Bq/kg	fish samples with cesium concentrations that exceeded 100 Bq/kg	Number of samples analyzed	Number of samples that exceeded 100 Bq/kg	concentrations	Number of samples analyzed	Number of samples that exceeded 100 Bq/kg	fish samples with cesium concentrations that exceeded 100 Bq/kg	Number of samples analyzed	Number of samples that exceeded 100 Bq/kg	fish samples with cesium concentrations that exceeded 100 Bq/kg
Near the port entrance	176	6	3%	49	3	6%	7	0	0%	12	0	0%	108	3	3%
Near the Southern breakwater	64	2	3%	11	1	9%	9	0	0%	9	1	11%	35	0	0%
Near the Northern breakwater	199	8	4%	13	0	0%	11	0	0%	41	0	0%	134	8	6%
Near the Eastern wave breaker	192	25	13%	42	5	12%	8	1	13%	23	5	22%	119	14	12%
Open intake channel for Units 1 through	ugh 4 21	13	62%	9	1	11%							12	12	100%
Near the wharf	26	4	15%	13	2	15%	3	1	33%	3	1	33%	7	0	0%
Total	678	58	9%	137	12	9%	38	2	5%	88	7	8%	415	37	9%
Near the East seawall* of the Units 1-4 intake open channel	31%	66%		37%	50%		21%	50%		26%	71%		32%	70%	
Other areas inside the port	69%	34%		63%	50%		79%	50%		74%	29%		68%	30%	